

TOWN OF BATTLEFORD

DECK GUIDELINES

Deck: a raised platform, with or without rails, for use by those occupying the principal building.

BUILDING PERMITS

Applicant must complete a Development Permit; Building Permit and CCA Checklist Form. All construction to be inspected by the Town's Building Inspector. Permits are to be completed and signed by the applicant. A building permit is valid for <u>6 months</u>. If the work has not started prior to this period; a new permit <u>must be obtained</u>, unless prior written approval has been granted. All contractors are required to be licensed with the Town and should be listed on the permit. Please contain loose debris on construction site.

SITE PLANS

Submit <u>in ink</u>, a <u>site plan drawn to scale</u> on a letter size paper (8 1/2" x 11") (use a ruler) or PDF file indicating the direction (north) or use area provided in checklist. Show the lot size, locations of all existing and proposed buildings and all setbacks (see Figure 1). Date and sign the site plan, include street address and legal description. Pictures or pamphlets can be submitted in addition to permit and site plan. Submit a copy of a surveyor's certificate if available. All measurements are to be done in metric.

INSPECTIONS

Please contact the Town's Building Inspector, Ryan Shepherd, CCA at 306-441-3989. Allow 2 business days' notice before inspections are required.

PROPERTY PIN LOCATION

It is the property owner's responsibility to find the property pins.

REQUIRED DECK SETBACKS

Front Yard Deck							
Less than 0.4m in height More than 0.4m in height							
Front Yard Projection	N/A	1.8m					
Side Yard	0m	0.5m					

Rear Yard Deck						
Less than 0.6m in height More than 0.6m in height						
Side Yard	0m	0.5m				
Rear Yard	3m	see rear yard projection				
Rear Yard Projection	N/A	3m				
Minimum setback requirements measured from the property line (See Figure 1)						

PROPERTY SETBACKS

Minimum setback requirements measured from the property line:							
	R1, R2	R3	R4, R4A	RMH			
Front Yard	6 meters	6 meters	7.5 meters	3 meters			
Side Yard	1.2 meters	1.2 meters	3 meters	1.2 meters			
Rear Yard	7.5 meters	4.5 meters	5 meters	3 meters			
Side Yard (corner)	3 meters	3 meters	3 meters	3 meters or 4.5 meters no lane or door faces side yard			

This is to use as a quick reference only. More information may be required depending on the type of development. Please refer all your questions to Town Hall at 306-937-6200. Before any type of construction, it is your responsibility to locate all above or underground utilities.

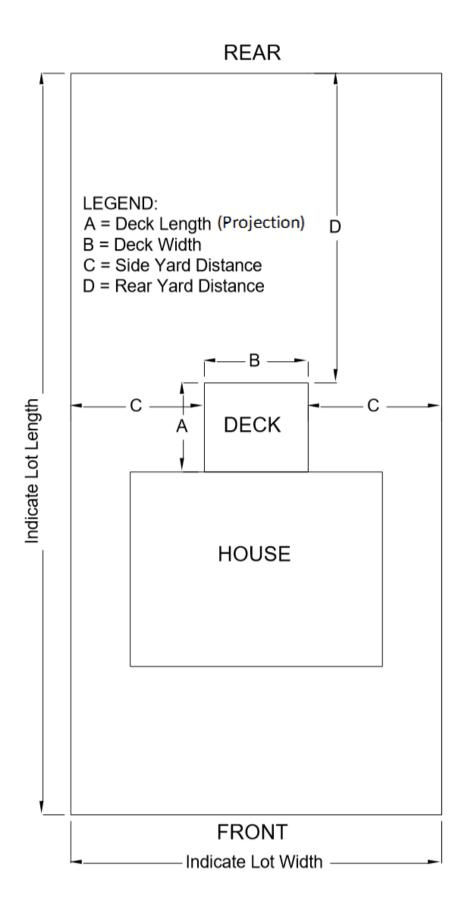


Figure 1 – Typical Site Plan



TOWN OF BATTLEFORD Application #: __

Application #:

APPLICATION FOR DEVELOPMENT PERMIT

- THIS IS NOT A BUILDING PERMIT-

You are advised to check the regulations in the Town of Battleford Zoning Bylaw that govern the type of development being proposed prior to completing this application. Fill out only those sections of the application which are relevant to your proposal. Attach additional sheets if necessary.


Applicant In	formation	2	Registered Ov	wner In	formation	(if differe	nt from a	pplicant)
Full Name Mail Address			Full Name Mail Address					
Phone Fax Email			Phone Fax Email					
			Liliali					
	ormation (include any applicable)							
Lot	Block Registered Plan No. ½ Sec		¬wp		Parcel No. __ Rge			W3M
Proposed De	velopment Information							
a) Existing Dist	rict (residential/commercial/industrial):							
				EXIS	TING BUIL	DING SI	ZE:	
b) Proposed Di	strict (residential/commercial/industrial):						
				PROF	POSED BUI	LDING S	IZE:	
c) Proposed co	nstruction and alteration of buildings: _							
d) List any adja	cent or nearby land uses (residential/co	mme	ercial/industrial	l):				
	nal information which may be relevant:_							
f) Proposed da	te of start: g)	Prop	osed date of co	omplet	ion:			

5	Development Context							
	Consult the Town of Battleford Official Community Plan Bylaw, Map 1 – Future Land Use Concept, and indicate with 🗴 wh							
the proposed development site is located within any of the following areas:								
	Existing Residential	Future Industrial	_					
	Existing Mixed-Use	Future Community Service						
	Existing Commercial	Future Parks & Recreation						
	Existing Industrial	Future Utilities & Infrastructure						
	Existing Community Service							
	Existing Parks & Recreation	Potential Residential						
	Existing Utilities & Infrastructure							
	Vacant & Agricultural Land							
		Potential Industrial						
	Future Residential	Potential Community Service						
	Future Mixed-Use	Potential Parks & Recreation	_					
	Future Commercial	Potential Utilities & Infrastructure						
6	Site Plan / Vicinity Map							
		ached page, include a Site Plan of the proposed development tha	эt					
	 a) boundaries and dimensions of the site and adjacent lots b) location and size of all existing and proposed buildings and structures c) utility lines, easements, or topographic features 	 d) treed areas, water courses or bodies, landscaping and proposed lot grade information e) location of existing and proposed access points to streets and lanes 						
7	Application Fees							
	As per the Town of Battleford Zoning Bylaw, Section 3.14 – Fe	ees, the applicable fees for a development permit are as follows:						
	a) Permitted principal use: \$100.00	e) Discretionary accessory use: \$200.00						
	b) Permitted accessory use: \$100.00	f) Discretionary ancillary use: \$200.00						
	c) Permitted ancillary use: \$100.00	g) Development appeal fee: up to \$50.00						
	d) Discretionary principal use: \$200.00	(as specified by the Development Appeals Board)						
	These fees do not include building permit fees. Building perm	nit fees will be in addition to any Development Permit Fees.						
8	Declaration of Applicant							
	Saskatchewan, solemnly declare that the above statements declaration conscientiously believing it to be true, and knowing	of in the Province of contained within this application are true, and I make this solem ng that it is of the same force and effect as if made under oath, an he entry upon the land described herein by the person(s) authorize required for reviewing this application.	n nd					
			_					
	Signature of Applicant	Date						
	TOWN of P	RATTIFFORD						

TOWN of BATTLEFORD

—— SASKATCHEWAN ——

SITE PLAN / VICINITY MAP



Plan Review Checklist - Decks


Home Owner/Builders: The following information is required when submitting an application for a residential building permit and before a building permit is issued. The plan review will not begin until all required information is provided.

Required Information:

- 2 sets of Site Plans with the following information
 - o Show size and location of proposed deck
 - Show size and location of existing buildings on property
 - Show lot dimensions and shape
 - o Show distance between buildings and property lines
 - o Show North direction arrow
- 2 sets of <u>Deck Layout Drawings</u> with the following information
 - o Interior wall location (if enclosed)
 - Window sizes and locations (if enclosed)
 - o Door sizes, location and swing direction
- 2 copies of the <u>Deck Checklist</u> properly filled out
 - Piles or an engineer's design may be required for a deck greater than 2' and 55m² or if the deck is supporting a roof load.
- 2 copies of the <u>Building Permit Application</u> properly filled out

Required On-Site Inspections: (inspection requirements may change depending on the project type and size)

- Plan Review (Prior to the commencement of any construction)
- Framing/Final (Prior to using deck)





TOWN OF BATTLEFORD APPLICATION FOR BUILDING PERMIT

FORM A PERMIT #_____

i ne undersigned	owner or agent	nereby applies for a	permit to:			
construct;	alter;	re-construct;	move-i	n pre-built;	move-in exist	ing,
a building accord	ding to the inform	nation below and to t	he plans a	and documents	attached to this	application.
Type of Building:		Unit Dwelling		Two-l	Jnit Dwelling	
Intended Use:						
Street address of	f construction:					
Owner:				Telep	ohone:	
Mailing Address:						
Contractor:				Telep	hone:	
Mailing Address:						
Zoning District:			-			
			CONSTRI	JCTION DETA		
Building Size:		Length:		Width:	Wal Heiç	jht:
No. of Story's:		Fire Esc	apes:		No. of Stairw	ays:
Width of Stairway	/s:	No. of E	No. of Exits: Width of Exits:			s:
lf moved in, year	built:			(include exter	ior and interior	pictures)
Route:						
Mover:				Date of Propos	sed Move:	
ITEM:	MATERIAL:		SIZE:	SPACING:	ОТН	ER DETAILS:
Footings: Mobile Homes:						
* Blocking:						
Foundation: Ext. Walls:						
ınt. Walls:	_					
Roof:						
Studding:						
Floor Joists: Beams:						
Rafters (Truss):						
Chimney:						
Other:						
Heating:	Туре:			Size: _		
Plumbing:	No. Baths:	Sinks:		W.C.'s:	Urinals:	
Lighting:		Foun	dation Soi	l Classification		tinued on Poverse

CONTRACTORS

	NAME:	MAILING ADDRESS:	TELEPHONE:	
Structural:				<u></u>
Plumbing:				
Electrical:				<u>—</u>
Painting & Decorating:				_
Excavation & Trucking:				_
Roofing:				<u>—</u>
Masonry:				
Estimated Cost of	of Building: (excluding site):	\$		
Floor area of buil	ding: (excluding unfinished	basement)	sq. ft. (m)	
Building Permit F	ee \$	Receipt No.		
compliance with	the building bylaw of the mu	ne municipality respecting building and unicipality and with any other applicable carried out by the municipality or its a Signature of Owner or Owne	e bylaws, acts and regulations re uthorized representatives.	
	npleted by Building Inspe	ctor)		
		tı	0	
a building to be u		on street address o		_
-		Plan		_
of 6 months, unle	ess by prior written agreeme ons, any deviation, omission	te of issue if work is not commenced went from the municipality or its authorized or revision to the approved application	ed representative. This permit is	issued under the
Estimated value of	construction \$	Permit fee \$	<u> </u>	_
Date zoning.building.per	mit.application.June/2013	Signature of Authorize	ed Representative	